

Efficient land use: tools and practices

Technical session 5/b

The role of urban governance in shaping the resilience of urban form

Date: 23rd of February,2021

Alaa Kassem.

LEED AP, Alexandria University, Faculty of Engineering, Architectural department, alaakassem92@hotmail.com

Keywords: Resilience, urban form, urban governance, space syntax, spatial justice

Executive summary

Throughout history, some cities, and despite challenges and change in socio-economic cultural factors through ages, they still continue to be viable, productive, and attractive for people. This continuity, flexibility and adaptability is how resilience is applied in the context of urban development studies and implemented in the 'resilient urban form' qualities. Where resilience here is against different management modes and policies over time, which shape our surrounding built environment, which in return affect people's spatial behavioural patterns. This study approaches resilience from the point of view of configuration as socio-spatial interface.

Acknowledging that the resilience of an urban form is a complex process between socio-ecological systems, it is also undeniably a path-dependant process. The institutional specificities of governance at the time that urban places were created can have a crucial bearing on the long-term resilience of urban form. At the same time, changing kinds and styles of governance can also shape resilience over time. Therefor our goal is to observe how the designed, as well as the built-in qualities of each urban form; undergoing unique long-term processes of land management through ownership, planning, investment and development, can aid/ constrain resilience.

This study deals with the interaction between urban governance and urban form, and the impact of change on inhabitancy, cultural identity and socio-spatial networks. Aiming to understand how spatial networks are formed through years, affecting inhibitors' sense of belonging, attachment, usage and perception and to study aspects of society and space relationship from the perspective of resilience.

The research in this paper constitutes a dual line of investigation; first, how the resilience of an urban form is being assessed from the spatial behavioural patterns and modes, second, what type of urban governing and management practices best served resilience in terms of the spatial patterns of people.

Through utilising theories and methodologies of space syntax and spatial justice in understanding people behavioural patterns in those 'designed', yet managed spatial network configurations, we are able to clarify the properties of a syntactical view of resilience by means of quantitative comparison of resilience between case studies. It is claimed that the resilience of an urban form cannot be only studied by comparing physical properties of built environments, but rather develop a broader set of measures that empower the altering social life, economic value, and environmental performance, to be taken into account. Comparing socio-spatial aspects in neighbourhood-scaled case studies' in past to present state, helps us know how our urban form is being shaped by actions, decisions and land management strategic approaches embedded in urban development and management practices over time.

Table of content

- 1. Introduction
- 2. Methodology
- 3. Relations between resilience of urban form and its governance
 - 3.1- Overview on resilience concepts
 - 3.2- Resilience of urban form
 - I. Built Environment
 - II. Activity
 - III. Image
 - 3.3- Urban land governance
 - Long-term perspectives
 - II. Urban scale planning
- 4. Merging Socio-spatial configuration approach in resilience measuring
 - 4.1- Limitations in Current approaches for measuring resilience
 - 4.2- Socio-spatial configuration approach.
 - I. Space syntax
 - II. Spatial justice
 - 4.3- Resilience measurement through socio-spatial perspective
- 5. Case studies
 - 5.1- Alexandria
 - 5.2- Selection criteria
 - 5.3- Characteristic features;
 Built Environment

Urban Governance

- orban doverna
- 5.4- Analysis5.5- Discussion
- 6. Conclusion

Introduction

With a dramatic rise in policy, practicies and planning discourses, over the last 3 decades, resilience is recently observed, as a contested concept in academic debates.

This popularity is related to how resilience theory explicitly deals with socio-ecological complex systems, adding strategic approaches to being safely ready and responsive to changes and potential threats. In contrast to sustainability discourses, ambiguously offering concepts of continuation and commitment to urban living conservation (Rega & Bonifazi, 2020). Resilience, as a term has been associated to anticipate / respond to major global challenges among the last 5 year, ranging from urbanisation, planning, sustainable development, climate change and hazards management discourses. Major global agendas have applied resilience as a prominent theme to implement global policies, including the

2030 Agenda-Sustainable Development Goals, the Addis Ababa Action Agenda, the World Humanitarian Summit Commitments to Action, the Sendai Framework on Disaster Risk Reduction, the Paris Agreement, and the New Urban Agenda.

The resilient urban form is becoming a fast-growing concept in urban development fields. The capability of a place to maintain its core values and functions, despite everyday minor to major challenges it faces, is reliant upon how the place is being managed and perceived by its inhabitants. The role of long-term processes of land management through relationships of ownership, planning, investment and development in showing how spaces evolve over time and form patterns of provision, adaptation and renewal. This paper explores how resilience can be shaped through the interplay between built as well as the 'designed' qualities of urban governance and urban form.

Through applying spatial network configuration to Resilience measures and studying how peoples' patterns of connectivity, integration and choice are being affected after different land management practices. This study utilizes methodologies of space syntax in studying people's behavioral patterns, concluding the resilience capacity of places from a sociospatial interplay.

This paper focuses on the resilience in response to slow variables; from the minor, every day and incremental to more major causing urban change. While technological and operational aspects of resilience have been widely studied, few studies linked the resilience to the cognitive dimension with the spatial dimension in response to changes over time. This research aims to explore how the change in urban governance policies impact the socio spatial networks, affecting the resilience of urban form through observing how the resilience of an urban form is reliant on long term process of land management and through developing an analytical and methodological approach in examining the resilience of urban form through spatial networks interrelationship with human behavior and cognitive factors. Through applying the methodology on two neighbourhoods in Alexandria, Egypt, to analyse the outcomes of different urban governance modes and planning policies and their impact on resilience.

Methodology

This research traces the transformations imposed on an urban form, by urban governance practicies represented in long-term processes of land use management.

Resilience is observed as a process building and dependent on dynamic socio-spatial qualities, resulting upon people interacting and experiencing space.

Urban form change is not only reflected on the physical aspects of the built environment, but also on the social, environmental and economic aspects. In addition to being reflective on the socio-spatial relations impacts, which results in a degree to which this urban form

is resilient. Therefore, built environment, space and people are observed as the main actors and variables in the resilience of urban form, which are affected by urban governance practicies and land use management policies.

Acknowledging the interrelationship between space and people, which socio-spatial configurational studies extensively addresses this link, this research utilises methodologies and techniques of space syntax and spatial justice, representative in quantitative and qualitative parameters. Where space syntax is a set of techniques for analyzing spatial layouts and human activity patterns in buildings and urban areas, where people are, how they move, adapt, develop and how they talk about it. While spatial Justice is about people's control over how urban space is imagined, planned/designed and lived. It is both a goal and a tool to be used in the process of design.

Upon selection process for the case studies, to be included in comparative analysis, aiming to observe resilience in measurable comparable attributes. Through historical dual comparative approach, of each neighbourhood's past and present, and to one another.

Though observations and tracking changes in each case study, where the data collection phase is including comparing different aspects of built environment, in addition to exploring urban governance practicies and processes of land ownership, planning and financing land uses on the long-term and upon developmental plans.

Then the analysis process when is divided into quantitative parameters through space syntax; connectivity, integration and choice, through depthmapX platform. And the qualitative parameters which are introduced the spatial justice theories and utilisation of spatial values to conclude comparable spatial claim, power and link with respect to each case study. Through indicatory measures in terms of estimate values of sufficiency (Table1).

Then the correlation process, upon selecting resilience attributes from past studies and correlating each attribute to the measurable and comparable parameters concluded from the analysis process.

By this, an evaluation of the managemental planning policies and developmental projects outcomes in respect to urban form resilience, through their impact on socio- spatial configurational interfaces, which helps in decision-making processes in planning, developing and managing a city, when resilience is an objective.

Rating system			
++	2		
+	1		
-	-1		
	-2		
	++ +		

Table 1 Rating system in the qualitative analysis

Relations between resilience of urban form and its governance

Overview on resilience concepts

Due to the evolving nature of the resilience thinking, it has been a major conceptual tool in dealing with disturbances in ecological and environmental studies, from the local to the global level. (Gunderson & Holling, 2002)

When applying resilience theory to cities, which is referred as the urban resilience, different conceptualisations have been studied (Christmann et al., 2012). Resilience can be seen as the ability to bounce back to the original state, enhancing stability and equilibrium (United Nations, 2017). This approach is applied in the Engineering resilience, where stability, resistance to disturbance and the speed of return are the measuring properties. (Gunderson & Holling, 2002)

Contrary to the Engineering resilience, the ecological resilience acknowledged the dynamic properties of ecosystems and the existence of multi-equilibria (Meerow et al., 2016). Where how the system observes instabilities as opportunities, be able to bounce forth and shift into another regime of behaviour (Barnes & Nel, 2017). Where the magnitude of disturbance a system can absorb and still persist, before changing its structure. Evolutionary resilience, which is also referred as the socio-ecological resilience, where the continuous adaptability and transformation are the distinguishing features of this approach. The focus in this stream is on the dynamic non-equilibrium aspects of systems undergoing continuous change (Meerow et al., 2016).

In addition to the conceptualisations of resilience, which results in different streams and capacities for identifying a resilient system, factors of change or the disturbance to which the system responds, has been varying a lot in resilience literature (Sharifi & Yamagata, 2018a).

Studies particularly dealing with urban resilience, tend to be divided into two types. First, resilience after drastic change, in the form of sudden shocks; as earthquakes, floods, hurricanes or even terrorist attacks (Coaffee, 2016; Savitch, 2008). Where focusing on how cities and urban communities recover from traumatic sudden events, is the major goal of these studies. Resilience of a system is associated with least vulnerability and more preparedness (Gunderson &Holling, 2002).

Second, resilience after the slower processes of transformation, in the socioeconomic, cultural, environmental and governmental aspects of a city and urban communities, over time, (Müller, 2011) or even interventions in the form of urban regeneration projects and developmental plans and policies, which shape slow variables creating urban change. Studies dealing with these more gradual changes (Eraydin, 2013), take into account properties which enable cities and urban communities to maintain value and regain stability over the long term (Müller, 2011). Authors aim to identify how the relationship

between change, stability and transformation is managed as a continuous dynamic process between complex systems and multi-actors (Ernstson et al., 2010).

Acknowledging the complexity and open character of urban and regional socioeconomic, cultural and political systems, cities' resilience are too complex to be referred to single or even multiple equilibrium state (Rega & Bonifazi, 2020). Therefore when it comes to spatial planning and urban studies, the evolutionary perspective represents the pathway which endures socio ecological systems' interactions and how change at one particular scale can extend over number of scales due to complex relationships and interpretations between them (Yamagata & Maruyama, 2016).

As the Engineering and ecological resilience conceptualisations tend to be applied in cities in terms of risk management and projecting future. Resilience objectives are to be efficiently prepared to face certain hazardous event, rather than taking a closer look in the historical contexts and everyday changes (Ernstson et al., 2010). By this, resilience with which this research is concerned, is far from the process-based understandings of adaptation and transformation, which emphasise the place of the physical in broader social process, and in this context, the ability of urban form, through ongoing urban interventions over years, to still be active and acting (Davis & Uffer, 2013).

Resilience of urban form

Social resilience as well as community resilience aimed to investigate the role of human, society and communities and their adaptive capacities in responding to certain event. Spatial resilience tends to focus more on the "space", where actions and activities take place (Cumming, 2011). Resilience attributes are therefore, correlated to the morphological urban fabric and urban design principles (Fleischmann et al., 2020). While the resilience of urban form seems to be more inclusive framework for "people", "space" and "form"; the urban form actors. Where "people" is responsible for the image of an urban form. "Space" is where people connect, act and live daily events. And "form", not only representing the physical aspects of the built environment, but also the social, environmental and economic (Table2).

Built Environment	Physical aspects	population, making adequate use of available infrastructure and spaces Support a diversity of other collected usages Provide levels of land cover according to different densities Create opportunities for a variety of street- based activities, according to how the built form is capable to be converted and adjusted to facilitate	Density levels of population Density of built form Street layout and building	Residential occupancy's intensity. Efficient of urban land usage and management. Development intensity in comparison to the available open space on the ground level. Adjustable capacity and changes of the built	
			topologies adaptations	environment in response to change over time in cultural, economic and social aspects.	
	Social aspects	 -Incorporate diverse land uses; where social and public amenities are included. -Share resources and facilities across social and economic categories through accommodating diverse tenure types. 	Land use diversity	Mixed-use development potential and its associated social, economic and environmental benefits.	
			Tenure diversity	Socio-economic heterogeneity.	
	Environ- mental aspects	accessible near and far places Enhance publicity for open accessible green spaces for biodiversity.	Public transport accessibility	Public transport and its associated benefits to environment sustainability.	
	aspecis		Green spaces	Preservation of open land, biodiversity Securing the right for public assets and accessibility over the long-term.	
	Economic aspects	Show relative stability overtime.	Property values	Change in property values over time and in comparison to the wider city and its role in gentrification or urban decay.	
-To which degree is this urban form is spatially connected or segregated.					
Activity -To which degree the vitality and street life is continued to be profound i -How this urban form is being perceived.					
Image		-To what degree it still upholds its identity visitors, and leaving what memory.	still upholds its identity and attraction towards its inhabitants and g what memory.		

Table 2 Urban form actors of change; built environment, activity and form

Acknowledging the effect of people on space and vice versa, where people shape the vitality of a space and space shapes sense of belonging in people (Feliciotti et al., 2016). This interrelated relationship between space and people is intensively studied in sociospatial studies (Stroink, 2020).

Upon focusing on the human factor, behavioural reactions and citizen-based approach are no longer studied alone, but rather in a spatial context, acknowledging the role of space (Forgaci & Van Timmeren, 2014). On the other hand, a space studied without people's effect is static, functional and theoretical-based approach. Therefore, this paper further the

socio-spatial perspective and utilises it in measuring the resilience of urban form and analyse the change effects on people and space over time, which will be noted in details in the next chapter.

- Urban land governance
Land governance is the interconnection
between its fundamental pillars; land policy,
land administration and land use
management (Ostrom & Janssen, 2004).
Land development is generated upon the
change in one or more of these pillars and
hence the change in land use planning.
To efficiently handle the whole system land
governance is needed. Which is to guide the
land sector through creating and regulating
action spaces for actors and promoted
activities (Wubie et al., 2020).

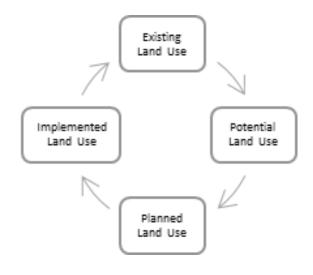


Figure 1 Change process in land use

Urban governance is how government, on the local, regional and national levels, in coordination with stakeholders, are responsible for the decision-making process in planning, financing and managing urban areas (Ostrom & Janssen, 2004). Complex interactions between the dynamic various aspects of land use planning, are responsible for the urban change. Where land use pattern is continuously subject to alternate (Beinat & Nijkamp, 1998) (Figure 1).

This process is controlled by city builders and decision making between stakeholders; land owners, planners and planning authorities and financing of development (Davis & Uffer, 2013). Landownership includes private property, whether single or common ownership and state property, where change in ownership patterns is reflected in specific rights and duties, and therefore accessibility of open space (Beinat & Nijkamp, 1998). While planning key functionalities are plan-making; guide spatial organisations and land uses, developmental; land assembly, infrastructure and construction control over, and regulatory; documentation and building regulations. While financing is about how developers and investors are involved in securing finances and decision-making processes related to development time scales (Oliveira, 2017). Across the different types of relationships between land ownership, planning and financing, there had been two main different aspects of governance and management strategies.

- I. Long-term perspectives
- Long-term land ownership

Utilising stability in developing strategies to directly invest in urban quality, while being able to derive benefits and returns over years for future society rather than individuals. (Barnes, 2009)

Long-term planning

Long - term development, lead be planning authorities, where management strategies depend on the capability of sustaining vision and governance principles, while changing leadership strategies to control areas of fragmented ownership. Due to future uncertainties and ongoing challenges of anticipating disturbances and change, long-term visions are difficult to plan and implement (Ortega et al., 2020). Where conceptualising more flexible and open form, allow adaptability over the long-term.

- Long-term investment in infrastructure
Upfront investment in public infrastructure including; streets, pavement and open
recreational spaces, squares and parks (Davis & Uffer, 2013). Through developing financial
mechanisms, to overcome the associated challenges with urban value creation.

II. Urban scale planning

Creating balance between private and public, on the short- and long-term interests and profits, while maintaining dynamic stability of diverse land uses and land tenure. (Davis & Uffer, 2013). Piecemeal development planning; parcel by parcel and building by building, tends to result in maximum profit, unless being efficiently regulated (Nagendra et al., 2004). Urban scale development tends to realise value through optimising and creating balance and equities between areas of greater intensity and revenue, through generating opportunities for the provision of resources types for urban form future. (Duit et al., 2010)

Merging Socio-spatial configuration approach in resilience measuring

Limitations in Current approaches for measuring resilience
Measuring resilience has been the most studied topic in resilience research over the years
(Figueiredo et al., 2018). It is thought that there had been a broad agreement that; upon
finding the right indicators, exact calculations and framework for resilience assessment,
planners and urban researchers would have gone a long path to working out how to best
build resilient cities and communities or examine and quantify resilience in urban areas
(Holling, 2013). But along extensive research, this process is proven to be much more
complicated than it seems to be (Sharifi, 2016).

As resilience definition throughout literature review has been varying to a wide degree, making it a more vague and contested term (Fikfak, 2018). Therefore, metrics found in current resilience measurement approaches are actually based on different understanding and conceptualisations of resilience as a term (Woolf et al., 2016). Moreover, observing resilience in fields like risk management, differs from fields of urban planning, economics and social sciences, etc (Cumming, 2011). Adding to this, aiming to study the resilience of "what", varied a lot, due to different dimensions resilience; physical, social, economic,

environmental and governmental. Multiple approaches are recently found in resilience measurements approaches, and yet not a single approach can be a fit-all approach for measuring such a complex term (Levine, 2014). Where observing resilience not as a constant static property, ability or character of a system, but rather as a dynamic multi-actor process (Brunetta & Caldarice, 2020).

Approaches to quantify resilience based on functionality and performance; example ASPIRE - Atlas of Social Protection Indicators of Resilience and Equity-, MCEER-Multidisciplinary Center for Earthquake Engineering Research- and PEOPLES - Population and Demographics, Environmental/Ecosystem, Organized Governmental Services, Physical Infrastructures, Lifestyle and Community Competence, Economic Development, and Social-Cultural - methodologies, which tend to reduce functionality to few clearly defined variables in coordination to certain events, though mathematical functions and models (Boeing, 2018). Where resilience is measured objectively, resulting in theoretical functionality, apart from actual performance on real life (Cumming, 2011).

Indicators based approaches, aiming for developing indices for a set of characteristics; measurements like poverty, through Human Property Index, development, through Human development index, etc. Livelihood vulnerability index and City resilience Index are examples for this approach (Gonçalves & Marques da Costa, 2013). Using judgemental models rather than empirical evidence, resulting in modular approaches. Which do not take into account the backstage actual actors and resilience building components. (Levine, 2014) Some indices do not cover all relationships, relying only on measuring a certain indicator for a certain character or dimension, through a specific formula or definition. Where the subjective measures are not covered and how they impact those indicators and indices (Jones & Tanner, 2015). Where at sometimes, when applied in practice, they have the capacity of changing the actual outcomes of these applied formulae and definitions.

Approaches based on frameworks and case studies, like Practical Action, USAID - United States Agency for International Development -, TANGO - Technical Assistance to NGOs - and DFID - Department for International Development. Offering a conceptual framework for resilience building upon satisfying certain actions and goals, not taking into account internal and external, sudden and slow, acute and incremental everyday variables, which all together often change the expected outcomes of the plan. (Levine, 2014)

As the resilience measurement approach tends to be one way oriented and exclusively measuring specific parameters, while ignoring others, the resulting outcomes tend to be moving apart from actual resilience measuring, but rather only measuring those selected parameters. (Hoffman & Hancock, 2017; Sharifi & Yamagata, 2018b)

Therefore, a need for a holistic framework, focusing on the analysis of variables and actual actors, rather than standardising attributes, seeking relevant characteristics and measuring them. (D'Ascanio et al., 2016)

Socio-spatial configuration approach.

When studying urban form, space cannot be observed as a neutral background to human activity, a fundamental aspect and influencer for people daily life activities and opportunities. (Kesteloot, 2005)

Morphological and configuration studies, in general, deal with the effect of space on social life, the way society interacts and opportunities offered by space to integrate and connect people and to what extent degrees of surveillance and control are over each other. (Goldhagen & Gallo, 2017)

Despite space being not deterministic of practice, it has a great role in inviting and stimulating certain actions, enabling a form of power in the social network of interaction (Legeby, 2013). Therefore, space cannot be only characterised by its individual properties, but rather the interactions upon which it inhabits and offer (Siavash, 2016).

Socio-spatial interfaces aim to link the relations between society and space, using methodologies, techniques and theories, while allowing the time factor to be taken into account (Fikfak et al., 2018). Actor-network theory and agent -based stimulation (Figure 2).

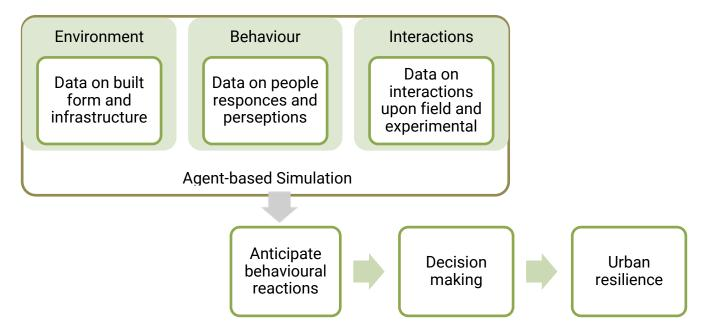


Figure 2 A framework for studying behavioural reactions through agent-based simulation

are crucial in utilising the human factor in morphological and configuration studies (Batty, 2013; Siavash, 2016).

However, urban modelling and simulation seem to be dominated by the analysis of aggregated level of urban systems' dimensions. (Batty, 2008). This is due to the difficulties and challenging approach in gathering fine scaled data, which by turn outlines a realistic approach (Lak et al., 2020). Therefore, there had been an agreement on the need for modelling knowledge or in other words; cognitive level of urban form, which is the level at which people in street interact and experience urban form (Armitage et al., 2012). This level of analysis which is independently acknowledged by urban geographers (Talen, 2003), spatial analysts (Kwan et al., 2003) and urban morphologists (Hillier, 1996) the lack of knowledge in.

Space syntax and spatial justice are two fundamental methodologies in addressing this gap (Fainstein, 2015; Abshirini & Koch, 2017). Both methodologies, offer simplified representation of real life, certain levels of abstraction and apply basic units of space, spatial attributes, links and values (Abshirini & Koch, 2017). While assuming that urban form represents a hierarchical patterns of different spatial configurations and equities; which are able to influence pedestrian movement, land use, densities, sense of belonging and empowerment. (Long & Ye, 2019; Brudermann et al., 2013)

Space syntax

Space syntax offers a set of analytical measures on the cognitive scale of urban form, where the development of "axial map", which is a network representation of space using graph theories, analysis spatial behavioural patterns (Marcus et al., 2016). Expanding space syntax research to wider areas of research in spatial morphology, and therefore heading to "spatial capital" (Marcus et al., 2016). In this framework, distance, density and diversity; the three main features and variables of spaces, with the distinct relations to generic aspects of human level in using space. In this perspective, spatial distance with accessibility to human activity, spatial density with the amount of human activity and spatial diversity with the differentiation of human activity.

- Connectivity measures the number of spaces immediately connecting a space of origin.
- Integration measures the accessibility in a network and closeness centrality
- Choice measures number of shortest paths, betweeness centrality (Freeman, 1977) and a good metric for the study of interactions between morphology and street networks.

Spatial justice

Spatial justice is about social production of a space, addressing impacts on social groups and their opportunities. (Lefebvre & Nicholson-Smith, 1991) Through reconfiguration of

how a space is used and by whom. Where the connection between spatial claim, power and link (Figure 3); as compromising factors resulting in understanding how the space is functioning at human scale (Bromberg et al., 2007).

Spatial justice utilises multi-dimensional method; layer approach, where urban form is studied as a set of layers functioning together. Network; tangible and non-tangible, visible and non-visible infrastructure, occupation; spatial patterns due to human use and surface; physical elements of built form.

Where upon the integration across these layers, a set of criteria was developed. Based on usage, experience and future values. (Bassett, 2013) (Table3)

- Usage value: organisation and efficiency.
 Where the criteria for measuring usage value are; Spatial cohesion, Accessibility,
 Usage and Positive / Negative interference.
- Experience value: value attachment, perception and Identity.
 Where the criteria for measuring experience value are: Past values, Diversity,
 Recognisability and Identity
- Future value: adaptability and functionality.
 Where the criteria for measuring future value are: Functionality in time, Expansion options, Adaptability and Sustainable structure

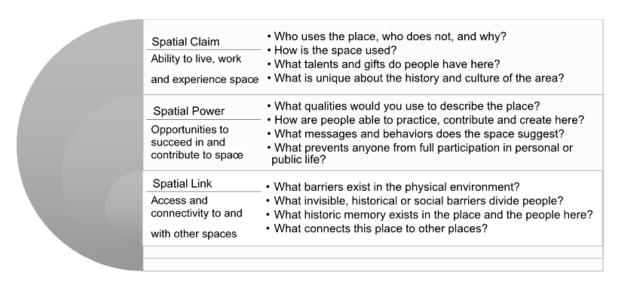


Figure 3 Spatial claim, power and link, definitions and detecting questions

Resilience measurement through socio-spatial perspective
Resilience of urban form can be treated as a trait or a process. Trait-based approaches investigate characteristics that enable cities; people, spaces and built form to adapt in the face of circumstances. While process-based approaches analyse the processes through which people mobilise in space, interact and experience within built environment (Samuelsson et al., 2019). This approach recognises the dynamic aspects of resilience, as

a varying capacity overtime and across different situations, through focusing on the dynamic influence of people and environment interactions over time.

	Criteria	Values	Key words	Measures
Spatial	Spatial cohesion	Usage	Urban network	Multi-functionality Ecological
Claim			Ecological network	integration Safety
			Public space	Social control
			Private/public interaction	
	Usage	Usage	Compactness	Construction density
			Multiple land use	Number of functions per unit
	Past Values	Experience	Relation to all that exists	Historic structures/elements
			Changes/disappearance	Cultural-historical expression
	Recognizability	Experience	'Experience-ability'	Form/size with function
			Continuity	
Spatial	Accessibility	Usage	Journey quality	Travel time (public and private)
Power			Connectivity	Reliability
				Distance and connectivity
	Adaptability	Future	Sensitive to changes in	Flexibility in development over
			function	time
			Lasting value	Investment value and
				depreciation
	Sustainable	Future	Functional dynamics	Integration of land use zoning
	structure		Simultaneous functions	with factors of
				environment/social cohesion
	Functionality in time	Future	Utilization of existing	Initial investments
			infrastructure	Phasing
			Logical sequencing	
Spatial	Positive / Negative	Usage	Stimulate positive	Added value connections
Link	interference		interference	(green & residential, residential
			Counteract negative	& working; transit & inner city)
			interference	Displacement
	Diversity	Experience	Social cohesion	Multiplicity of social factors
			Differentiation	
	Identity	Experience	Modern character	Contribution to future history
			(upgrading)	Fits into context
			Articulation of spatial	
			systems	
	Expansion option	Future	Growth factors	Intensification
				Dispersion

Table 3 Main criteria, keyword and measures of spatial claim, power and link, with respect to spatial values

Socio-spatial perspective reveals how process-based approaches are applied, through deeper analysis for how people respond to change while allowing spatial variations and time factor to be taken into account (Jones& Tanner, 2015).

Resilience of urban form through socio-spatial prospective means the degree to which spatial configurations formulates spatial interface, before and after change, measuring the impact of change on inhabitancy and cultural identity (Koch & Miranda ,2013). A resilient urban form is about the attractiveness it holds to people, though maintaining cultural diversity, sense of belonging and socioeconomic benefits overtime. Allowing urban design

principles of place making to take place in this interplay (Marcus & Colding, 2014; Ischak et al., 2017).

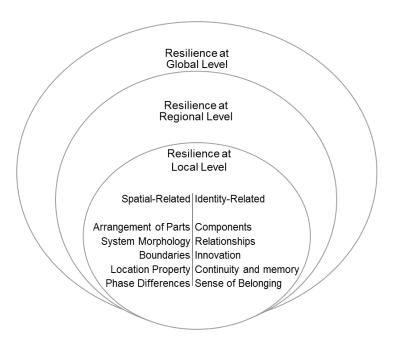


Figure 4 Boundaries as socio ecological landscapes; land uses and tenure, fences and roads. Hierarchical theories at studying resilience at the local, regional and global levels, suggests that resilience at a certain is influenced by event of change at any level. While the local level of resilience is reliant on identity and spatial aspects

In 2014, Parsons et al., offered a proposal for including cognitive model of resilience, dealing with multiple internal cognitive processes in urban form. Focusing on the human behaviour, experimental and perception aspects, cognitively organises spaces in a topological manner. (Turner & Penn, 2002) And therefore an urban form is perceived as a set of slow variables and a powerful tool in influencing human behavioural patterns, activities and experiences.

Case studies

Alexandria is located along the western coast of the Mediterranean Sea in Egypt. As Cairo is the capital of Egypt, Alexandria represents the second capital and the second largest city in terms of population and importance; as the main port in Egypt and as a historical, coastal and touristic city. Since the foundation of Alexandria at 331 B.C. By Alexander the Great, the city had passed through various processes of change over time; demographics, social, environmental, economic and governmental changes, which led to its rapid growth, urban extension and urbanisation of the city. Alexandria has witnessed multiple urban expansion plans throughout its history, which resulted in broad postive and negative manifestations, which affects resilience of the city on the regional and local level (Othman et al., 2020). On the local level, extension processes had been in the horizontal axis along

the waterfront, and recently a deeper longitudinal extension along the perpendicular axis and away from the water front main spines.



Figure 5 Location of the two neighbourhoods in relation to the whole city (right) in relation to main horizontal and longitudinal streets and railway and tram pathways (left)

The city's urban fabric is planned upon main horizontal streets, along the waterfront line and parallel to it. This horizontal plan had detached - in the past- many areas and districts, which are located far away from the coastal line.

As population increases in the city, congestion and mobility challenges were found in the city's main streets, nodes and connecting spines. Therefore, the government lead several projects for bridges' construction to overcome these challenges, facilitate movement and connect segregated areas to the city.

The government long vision planning for the city introduces touristic developmental plans along the coastal line of the city, including projects like; sidi gaber development, elmontaza renewal, bahary and el-khaledeen reusing and renovation plans.

On the other hand, the southern side on the city, since the most predominant route, Abu-Qir railway, divides the city to northern and southern the route (Othman et al., 2020). El-Mahmoudeya canal which once represented the secondary waterfront line in the southern edge of the city. El-Mahmoudeya canal road replanning and developmental peoject has been one of the recent great projects in Alexandria, upon canal backfill and constructing new street networks, with water features, gathering nodes, retail and recreational spots. Aiming to turn this new axis as a connection and attraction feature away from the city centre and waterfront main axis to shift densification.

- Selection criteria
- Location and proximity to developmental projects

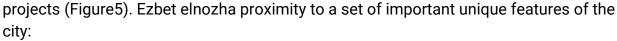
Along those major projects stated above, two neighbourhoods experienced a lot of change in urban fabric, land uses, planning and management policies.

Sidi gaber, located on the northern side of the city witnessing the waterfront touristic plans (Figure 5). As well as its location, within the railway main station in the downtown of the city. Sidi gaber station which also passed through several renovation projects, street

layout adaptations and nearby retail and service buildings. While preserving the historical features of the station, which was once an edge to the city urbanisation and population residence. And now, a central hub of the city and representing a main node along Gamal Abdelnasser street and a tram station connecting almost all of the northern areas of the city.

New land uses and projects in Sidi gaber (Figure6); touristic project, water front expansion, sidi gaber bridge, under bridge parking, restaurants, recreational hub, ball rooms, multi-purpose tower, new residential buildings, hotel, train station renovation, service buildings and multi-story garage

While Ezbet elnozha is located on the southern side of the city and experiencing el mahmouheya canal redevelopment project and new urban expension



- Elnozha airport, which was set to closure few years ago, and now futuristic projects are proposed for reusing its land, which will revive the agricultural road and create a new city extension towards this edge. Therefore, land values are increasing and gentrification

indicators are found along this neighbourhood.

- Green areas, two of the historical and few green areas in Alexandria; Antoniados garden, on the eastern side and the entertainment forests on the western side of the neighbourhood, which unfortunately is now coming to an end and decay, to inhabit multiple projects.

- The new Alexandria Governorate building.

New land uses and projects in Ezbat elnozha (Figure7); el mahmoudeya canal road re-planning, new university campus, hotel, airport closure and reusing land into futuristic projects, international schools, shopping mall, bridges, residential compounds, mosques and ballrooms complex, new Alexandria government building and reusing "entertainment forest' into new recreational projects

- Different urban governance strategies





Figure 6 Sidi gaber maps 2001 (top) and 2021 (bottom), while highlighted spots of land use changes, bridges and developments plans bridges locations





Figure 7 Ezbet elnozha maps 2001 (top) and 2021 (bottom), while highlighted spots of land use changes, bridges and developments plans bridges locations

Sidi gaber had followed long-term visions in planning, land ownership and infrastructure, while projects had been lead and financed through authorities and governmental investments.

Land use management	Ezbet El-Nozha	Sidi gaber
Land ownership	Fragmented ownership Privatisation	Long-term ownership
Planning	Urban scaled projects profit based	Long-term perspectives
Financing	Investors	Authorities Government investment

Table 4 Urban governance compared in two case studies

On the other hand, Ezbet elnozha was initially planned to be an industrial area, and an extension to the industrial zones in the city. But this vision and plans are completely changed now, due to urban extension plans into this area. Which, due to its proximity to the fast-growing area; smouha, the new attraction spot for development and investment, Ezbet el-nozha is observed as an extension it.

Land ownership had changed a lot through years, from public to private, where privatisation changed land uses and initiated profit-based projects. Though fragmented ownership and urban scaled project, this neighbourhood experienced revival, densification and a mixed-use development potential. Private investors observe Ezbet elnozha as an investment spot and finance projects led by them or by governmental and authorities plans (Table 4).

Built environment aspects

Levels of population density is observed on a wider range in Sidi gaber, despite the fast urbanisation and densification projects in Ezbet el nozha. Large plot areas and open spaces in comparison to floor levels are observed in Ezbet el nozha, while Sidi gaber is featured by high density of built form and residential buildings are built on total plot area. Upon comparing physical adaptations in buildings and street layouts, Ezbet elnozha had a greater potential of adaptation to changes, from industial to mixed use neighbourhood, which aided the diversity in land use and tenure in Ezbet elnozha compared to Sidi gaber. In terms of environmental aspects public transportation in Sidi gaber, as an old central

district and main transportation hub of the city, exceeded Ezbet elnozha in terms of accessibility for public and private transportation. Ezbet elnozha, on the other hand, new bridges facilitated private accessibility to and from the neighbourhood, to all other areas in

Built Environment			Ezbet El-Nozha	Sidi gaber
Physical	Density	Levels of population	+	+ +
		Built form	-	+ +
	Street layout and building topologie adaptations	s	+ +	-
Social	Diversity	Land use	+ +	+
		Tenure	+ +	+
Environmental	Public transport accessibility		-	+ +
	Green spaces		+	-
Economic	Property values		+ +	-

Table 5 Built environment aspects compared in two case studies

the city. Where it is no longer a segregated area at the boundaries of the city. Unfortunately, preservation of green areas in Ezbet elnozha did not take the expected importance in the development, despite being a potential for a spot for parks and open green areas. On the economic side, Ezbet elnozha, due to being an investment spot, property values had risen dramatically in the last few years, where informal low-income settlements, as the residential feature in the past of Ezbet elnozha, is now a home to high income residents and gated communities (Table 5).

Space syntax

Upon analysing connectivity, integration and choice to a specific radius, the results are reflective to people movement patterns in real life. Analysis in this research is based on pedestrian level and walkability with radius of 800 metres, representing the local level of examination, while on the global level, a radius of 25,000 metres, the relative automotive distances (Figures 8 & 9).

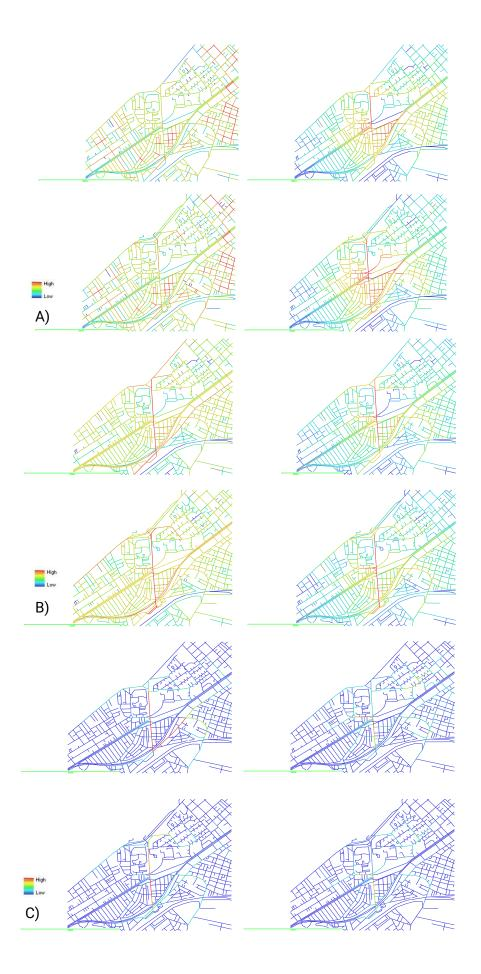


Figure 8 Sidi gaber, A) connectivity B) integration C) Choice. 2001 maps (above) and 2021 maps (below). Global scale of analysis at radius 25,000m (left), local scale of analysis at radius 800m (right)

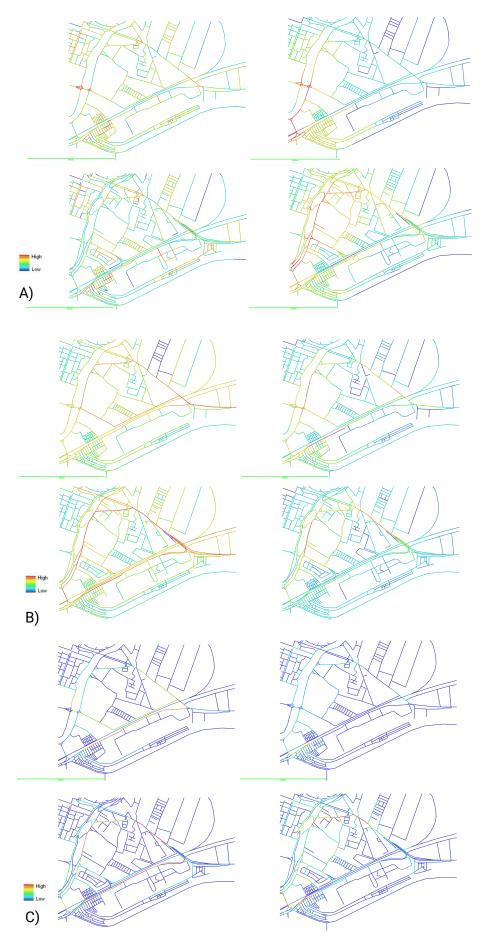


Figure 9 Ezbet elnozha, A) connectivity B) integration C) Choice. 2001 maps (above) and 2021 maps (below). Global scale of analysis at radius 25,000m (left), local scale of analysis at radius 800m (right)

		Ezbet El-Nozha	Sidi Gaber
			change
Connectivity	T64 Connectivity	-0.15	-0.6
	T64 Total Connectivity	42.97	10.16
	T64 Connectivity R800 Metric	45.85	0.58
Integration	T64 Integration R25000 Metric	35.28	4.04
	T64 Integration R800 Metric	22.17	3.95
Choice	T64 Choice R25000 Metric	49.02	19.95
	T64 Choice R800 Metric	81.95	5.25

Table 6 Percentage of change through years from 2001 and 2021, in each case study

Percentages of change in terms of connectivity, integration and choice, after development and land use changes, are obviously high in Ezbet elnozha compared to Sidi gaber, which showed relatively small differences in the numerical values, when compared to predevelopment (Table 6).. This is due to changes in street networks, land uses and densification in Ezbet elnozha, while static long-term vision in Sidi gaber development. Negative percentages in both neighbourhoods in terms of connectivity, after development, are reflections to the effect of bridges on connectivity. On the contrary, upon comparing the two neighbourhoods measures in the meanwhile, Sidi gaber shows relatively higher values in connectivity, integration and choice measures. (Table 7).

Sidi Gaber		Ezbet			
Ezbet	Criteria	E-Nozfaidi			
El-Nozha	Connectivity	3.14 gaber			
	Connectivity Spatial	+ +			
4030.65	Total Cohesi Ofivity	2924.33			
+	Usage	++			
997.68	Local Connectivity	580.52			
	Past Values	-			
215.28	Global Integration	177.12			
+	Recognisability	+			
83.35	Local Integration	53.92			
-	Spatial claim	++++			
27052.70	Global Choice	21/790.30			
 	A 11.11.1	 			
2839.53	<u>LAGERSRUHÜEY</u>	1551.33 +			
++	Adaptability	-			
Tab <mark>l</mark> e 7 Values analysing the pr	Table 7 Values of Connectivity, The gale and Choice upon analysing the present maps \$2000 to fee two case studies				
-	Functionality	+			
+++	Spatial power	+			
•	·				
++	Positive	-			
	/Negative				
	interference				
+	Diversity	++			
-	Identity	++			
++	Expansion	-			
	option				
++++	Spatial link	++			
		-			

Table 8 Estimated values for comparing the two case studies spatial claim, power and link through a set of criteria

Spatial justice

Sidi gaber showed higher estimated values in comparison to Ezbet elnozha in its spatial claim, as usage values; spatial cohesion and usage increased in Sidi gaber. Spatial link, is higher is ezbet elnozha, due to its increase in future values; positive and negative interfaces and expansion option. While experience values and social aspects; diversity and identity which increased in Sidi Gaber. Spatial power, is also stronger in Ezbet elnozha due to higher future values of adaptability (Table 8). Therefore, Sidi gaber experienced higher values in usage and experience values, while lower future values when compared to Ezbet elnozha (Table 9).

Upon correlation with resilience attributes found in literature, with the estimated values and findings from space syntax and spatial justice parameters, based upon comparative analysis (Cruz et al., 2013; Eraydin, 2013)

Sidi Gaber	values	Ezbet El-Nozha
5	Usage value	3
4	Experience value	-1
-2	Future value	4

Table 9 Spatial values of the two case studies compared

- Flexibility: modification and adaptation capacities and is correlated to; connectivity, choice, experience and future parameters
- Efficiency: effective response and functionality and is correlated to; integration and usage parameters
- Capital building: shaping social cohesion and foresting future capacities and is correlated to; choice, experience and future parameters
- Physical/ social connectivity: degree of social and physical linkages and is correlated to; connectivity, usage and experience parameters (Eraydin, 2013)

- Discussion

Flexibility and efficiency attributes are higher in Ezabt elnozha, while capital building and physical/ social connectivity attributes are higher in Sidi gaber. Long term perspectives and planning regulations enhanced capital building and physical/ social connectivity, which aids resilience. Urban scale projects and investments led to higher efficiency and flexibility, due to diversity in land uses, and higher land values, while gated communities, building-by-building development and fragmented ownership led to loss in capital building and physical/social connectivity

Conclusion

Development projects are management processes of land use on the long term shapes the society and space interrelationship, which shapes the resilience and adaptability capacities of a city to continue through years and overcome challenges. Throughout this methodology and comparative analysis, in terms of quantitative parameters as connectivity, integration and choice, and qualitative values as the usage, experience and future, the two cases studied are studied across all levels; the social, spatial, built environment level of its different aspects level. While urban governance and planning policies are observed as the agent of change, and a main motivator to aid or constrain resilience of urban form. Resilience is not a fit to all process upon satisfying certain attributes and criteria, rather a unique process in each urban form

References

- o Abshirini, E., & Koch, D. (2017). Resilience, space syntax and spatial interfaces: The case of river cities. A| Z ITU Journal of the Faculty of Architecture, 14(1), 25-41.
- Armitage, D., Béné, C., Charles, A. T., Johnson, D., & Allison, E. H. (2012). The interplay of well-being and resilience in applying a social-ecological perspective. Ecology and Society, 17(4).
- Barnes, A., & Nel, V. (2017). Putting spatial resilience into practice. In Urban Forum (Vol. 28, No. 2, pp. 219-232). Springer Netherlands.
- o Barnes, G. (2009). The evolution and resilience of community-based land tenure in rural Mexico. Land Use Policy, 26(2), 393-400.
- Bassett, S. M. (2013). The role of spatial justice in the regeneration of urban spaces:
 Groningen, The Netherlands. MUP Capstone.
- Batty, M. (2008). The size, scale, and shape of cities. Science 319:769-771 http://dx.doi.org/10.1126/science.1151419
- o ----- (2013). The new science of cities. MIT Press, Cambridge, Massachusetts, USA.
- Beinat, E., & Nijkamp, P. (Eds.). (1998). Multi criteria analysis for land-use management (Vol. 9). Springer Science & Business Media.
- Boeing, G. (2018). Measuring the complexity of urban form and design. Urban Design International, 23(4), 281-292.
- Bromberg, Ava, Gregory D. Morrow, Deirdre Pfeiffer (2007). Spatial Justice. Critical Planning: A Journal of the UCLA Department of Urban Planning. Retrieved from: http://publicaffairs.ucla.edu/sites/default/files/Editorial_UCLA_Crit_Plan_v14%20copy.pdf
- Brudermann, T., Rauter, R., & Yamagata, Y. (2013). Behavioral aspects of urban resilience. Innovation and Supply Chain Management, 7(3), 83.
- Brunetta, G., & Caldarice, O. (2020). Spatial Resilience in Planning: Meanings, Challenges, and Perspectives for Urban Transition. Sustainable Cities and Communities, 628-640.
- Christmann, G. B., Ibert, O., Kilper, H., & Moss, T. (2012). Vulnerability and resilience from a socio-spatial perspective: Towards a theoretical framework (No. 45). Working Paper.
- Coaffee, J. (2016). Terrorism, risk and the global city: Towards urban resilience.
 Routledge.
- Cruz, S. S., Costa, J. P. T., de Sousa, S. Á., & Pinho, P. (2013). Urban resilience and spatial dynamics. In Resilience thinking in urban planning (pp. 53-69). Springer, Dordrecht.
- Cumming, G. S. (2011). Spatial resilience in social-ecological systems. Springer Science & Business Media.
- o D'Ascanio, F., Di Ludovico, D., & Di Lodovico, L. (2016). Design and urban shape for a resilient city. Procedia-Social and Behavioral Sciences, 223, 764-769.

- Davis, J., & Uffer, S. (2013). Evolving Cities: exploring the relations between urban form 'resilience 'and the governance of urban form.
- Duit, A., Galaz, V., Eckerberg, K., & Ebbesson, J. (2010). Governance, complexity, and resilience.
- Eraydin, A. (2013). "Resilience Thinking" for Planning. In Resilience thinking in urban planning (pp. 17-37). Springer, Dordrecht.
- Ernstson, H., Van der Leeuw, S. E., Redman, C. L., Meffert, D. J., Davis, G., Alfsen, C., & Elmqvist, T. (2010). Urban transitions: on urban resilience and human-dominated ecosystems. Ambio, 39(8), 531-545.
- Fainstein, S. (2015). Resilience and justice. International Journal of Urban and Regional Research, 39(1), 157-167.
- Feliciotti, A., Romice, O., & Porta, S. (2016). Design for change: five proxies for resilience in the urban form. Open House International.
- Figueiredo, L., Honiden, T., & Schumann, A. (2018). Indicators for resilient cities.
 Working paper. Regions and Cities, OECD
- Fikfak, A., Kosanović, S., Konjar, M., & Anguillar, E. (2018). Sustainability and resilience socio-spatial perspective. Netherlands: TU Delft Open.
- Fleischmann, M., Romice, O., & Porta, S. (2020). Measuring urban form: Overcoming terminological inconsistencies for a quantitative and comprehensive morphologic analysis of cities. Environment and Planning B: Urban Analytics and City Science, 2399808320910444.
- Forgaci, C., & Van Timmeren, A. (2014). Urban form and fitness: Towards a space-morphological approach to general urban resilience. In ISDRC 2014: 20th Annual International Sustainable Development Research Conference" Resilience—The New Research Frontier", Trondheim, Norway, 18-20 June 2014; Authors version. International Sustainable Development Research Society (ISDRS).
- Freeman, L.C. (1977) A Set of Measures of Centrality Based on Betweenness.
 Sociometry, 40, 35-41.
- o Goldhagen, S. W., & Gallo, A. (2017). Welcome to your world: How the built environment shapes our lives. New York: Harper.
- o Gonçalves, C., & Marques da Costa, E. (2013). Framework and Indicators to Measure Urban Resilience. In AESOPACSP Joint Congress, Dublin (p. 16).
- o Gunderson, L.H. and Holling, C.S. (2002) Panarchy: Understanding Transformations in Human and Natural Systems. Island Press, Washington.
- Hoffman, R. R., & Hancock, P. A. (2017). Measuring resilience. Human factors, 59(4), 564-581.
- o Hillier, B. (1996). Space is the machine. Cambridge University Press, London, UK.
- o Holling, K. (2013). A Multi-dimensional approach for measuring resilience. Working Paper. Oxford: Oxfam GB.
- Ischak, M., Setioko, B., & Nurgandarum, D. (2017). Socio spatial adaptation as a resilience form of native unplanned settlement in confrontation with new planned settlement development pressure (case study: enclave native settlement in Serpong,

- Tangerang). In IOP Conference Series: Earth and Environmental Science (Vol. 99, No. 1, p. 012009). IOP Publishing.
- Jones, L., & Tanner, T. (2015). Measuring 'subjective resilience': using peoples' perceptions to quantify household resilience.
- Kesteloot, C. (2005). Urban socio-spatial configurations and the future of European cities. Cities of Europe: Changing contexts, local arrangements and the challenge to urban cohesion, 123-148.
- Koch, D., & Miranda Carranza, P. (2013). Syntactic resilience. In 9th International Space Syntax Symposium, Seoul Sejong University 2013 (pp. 54-1). Sejong University Press.
- Kwan, M.-P., A. T. Murray, M. E. O'Kelly, and M. Tiefelsdorf. 2003. Recent advances in accessibility research: representation, methodology and applications. Geographical Systems 5:129-138.
- Lak, A., Hasankhan, F., & Garakani, S. A. (2020). Principles in practice: Toward a conceptual framework for resilient urban design. Journal of Environmental Planning and Management, 63(12), 2194-2226.
- Lefebvre, H., & Nicholson-Smith, D. (1991). The production of space (Vol. 142).
 Blackwell: Oxford.
- Legeby, A. (2013). Patterns of co-presence: Spatial configuration and social segregation (Doctoral dissertation, KTH Royal Institute of Technology).
- Levine, S. (2014). Assessing resilience why quantification misses the point. Working Paper. London: Overseas Development Institute
- o Long, Y., & Ye, Y. (2019). Measuring human-scale urban form and its performance.
- Marcus, L., & Colding, J. (2014). Toward an integrated theory of spatial morphology and resilient urban systems. Ecology and Society, 19(4).
- Marcus, L., Giusti, M., & Barthel, S. (2016). Cognitive affordances in sustainable urbanism: contributions of space syntax and spatial cognition. Journal of urban design, 21(4), 439-452.
- Meerow, S., Newell, J. P., & Stults, M. (2016). Defining urban resilience: A review.
 Landscape and urban planning, 147, 38-49.
- Müller, B. (2011). Urban and regional resilience—A new catchword or a consistent concept for research and practice?. In German Annual of Spatial Research and Policy 2010 (pp. 1-13). Springer, Berlin, Heidelberg.
- Nagendra, H., Munroe, D. K., & Southworth, J. (2004). From pattern to process:
 landscape fragmentation and the analysis of land use/land cover change.
- Oliveira, E. (2017). Land Ownership and Land Use Development: The Integration of Past, Present, and Future in Spatial Planning and Land Management Policies by Erwin Hepperle, et al. Landscape Journal: design, planning, and management of the land, 36(2), 119-121.
- Ortega, M., Pascual, S., Elena-Rosselló, R., & Rescia, A. J. (2020). Land-use and spatial resilience changes in the Spanish olive socio-ecological landscape. Applied Geography, 117, 102171.

- Ostrom, E., & Janssen, M. A. (2004). Multi-level governance and resilience of socialecological systems. In Globalisation, poverty and conflict (pp. 239-259). Springer, Dordrecht.
- o Othman, A., Al-Hagla, K., & Hasan, A. E. (2020). The impact of attributes of waterfront accessibility on human well-being: Alexandria Governorate as a case study. Ain Shams Engineering Journal.
- Parsons, S., Kruijt, A. W., & Fox, E. (2016). A cognitive model of psychological resilience.
 Journal of Experimental Psychopathology, 7(3), 296-310.
- Rega, C., & Bonifazi, A. (2020). The Rise of Resilience in Spatial Planning: A Journey through Disciplinary Boundaries and Contested Practices. Sustainability, 12(18), 7277.
- Samuelsson, K., Colding, J., & Barthel, S. (2019). Urban resilience at eye level: Spatial analysis of empirically defined experiential landscapes. Landscape and Urban Planning, 187, 70-80.
- Savitch, H. V. (2008). Cities in a Time of Terror: Space, Territory, and Local Resilience.
 New York.
- Sharifi, A. (2016). A critical review of selected tools for assessing community resilience. Ecological indicators, 69, 629-647.
- Sharifi, A., & Yamagata, Y. (2018a). Resilience-oriented urban planning. In Resilience-oriented urban planning (pp. 3-27). Springer, Cham.
- o ----- (2018b). Resilient urban form: A conceptual framework. In Resilience-Oriented Urban Planning (pp. 167-179). Springer, Cham.
- Siavash, Y. S. (2016). Achieving Urban Resilience: Through Urban Design and Planning Principles (Doctoral dissertation, Oxford Brookes University).
- Stroink, M. L. (2020). The Dynamics of Psycho-Social-Ecological Resilience in the Urban Environment: A Complex Adaptive Systems Theory Perspective. Front. Sustain. Cities, 2, 31.
- o Talen, E. (2003). Measuring urbanism: issues in smart growth research. Journal of Urban Design 8:195-215.
- o Turner, A., & Penn, A. (2002). Encoding natural movement as an agent-based system: an investigation into human pedestrian behavior in the built environment. Environment and planning B: Planning and Design, 29(4), 473-490.
- Woolf, S., Twigg, J., Parikh, P., Karaoglou, A., & Cheaib, T. (2016). Towards measurable resilience: A novel framework tool for the assessment of resilience levels in slums.
 International Journal of Disaster Risk Reduction, 19, 280-302.
- o United Nations (2017). Trends in urban resilience. City Resilience Profiling.
- Wubie, A. M., de Vries, W. T., & Alemie, B. K. (2020). A Socio-Spatial Analysis of Land Use Dynamics and Process of Land Intervention in the Peri-Urban Areas of Bahir Dar City. Land, 9(11), 445.
- o Yamagata, Y., & Maruyama, H. (2016). Urban resilience. Springer.